## **Marguerite Linke**

From:	Bryant, Linda C. <linda.bryant@dos.myflorida.com></linda.bryant@dos.myflorida.com>
Sent:	Tuesday, July 19, 2016 4:10 PM
To:	Marguerite Linke
Cc:	County Ordinances
Attachments:	Hernando20160719_Ordinance2016_10_Ack.pdf
Importance:	High

Here you go, previous letter for 2016-10, had the incorrect filing date, sorry about that.

The Department of State is committed to excellence. Please take our <u>Customer Satisfaction Survey</u>.



FLORIDA DEPARTMENT Of STATE

**RICK SCOTT** Governor **KEN DETZNER** Secretary of State

July 19, 2016

Honorable Don Barbee Jr. Hernando County Clerk's Office 20 North Main Street, Rm. 3621 Brooksville, Florida 34601

Attention: Marguerite Linke, Administrative Services

Dear Mr. Barbee:

Pursuant to the provisions of Section 125.66, Florida Statutes, this will acknowledge receipt of your electronic copy of Hernando County Ordinance No. 2016-10, which was filed in this office on July 19, 2016.

Sincerely,

Ernest L. Reddick Program Administrator

ELR/lb

1	ORDINANCE NO.: 2016- 10
2	10
3	AN ORDINANCE AMENDING THE HERNANDO COUNTY
4	COMPREHENSIVE PLAN BY AMENDING SECTION E RELATING TO THE
5	FUTURE LAND USE MAP AS AFFECTING 10 ACRES OF LAND GENERALLY
6	LOCATED ON THE NORTH SIDE OF SR 50 WEST OF THE OAK HILL
7	HOSPITAL ENTRANCE; APPROVING AND ADOPTING CPAM-15-02;
8	PROVIDING FOR SEVERABILITY; AND PROVIDING FOR AN EFFECTIVE
9	DATE.
10	
11	WHEREAS, in 1985, the Florida Legislature adopted the Local Government
12	Comprehensive Planning and Land Development Regulation Act as set forth in §§ 163.3161
13	through 163.3215 Florida Statutes (the "Act"); and,
14	WHEDEAS on June 7 1000 the Board of County Commissioners adopted Ordinance
15 16	WHEREAS, on June 7, 1989, the Board of County Commissioners adopted Ordinance 89-9 which adopted the Hernando County Comprehensive Plan, as such Plan or portions thereof
17	have been subsequently amended ("Comprehensive Plan"); and,
18	have been subsequentry amended ( Comprehensive Franc), and,
19	WHEREAS, the instant request is for the Hernando County Board of County
20	Commissioners ("BOCC") to amend Section E of the County's adopted Comprehensive Plan
21	relating to the Future Land Use Map (a complete copy of the amendment is collectively attached
22	as Exhibit "A" hereto and made a part hereof) and hereinafter referred to as CPAM-15-02; and,
23	
24	WHEREAS, CPAM-15-02 is an amendment to the County's Future Land Use Map
25	involving land that is ten (10) acres or less in size (as generally located at the on the north side of
26	SR 50 west of the Oak Hill Hospital entrance and which has been determined by the Hernando
27	County Planning Department to constitute a "small scale development amendment" based upon
28	the criteria set forth in § 163.3187(1)(c), Florida Statutes; and,
29 30	WHEREAS small goals devialerment emendments are symmetric from state and regional
30	WHEREAS, small scale development amendments are exempt from state and regional review pursuant to § 163.3187, Florida Statutes; and,
32	review pursuant to § 105.5187, 1 londa Statutes, and,
33	WHEREAS, the BOCC conducted a public hearing on July 12, 2016, in connection with
34	the adoption of CPAM-15-02 as an amendment to the County's adopted Comprehensive Plan.
35	
36	NOW THEREFORE:
37	
38	BE IT ORDAINED BY THE BOARD OF COUNTY COMMISSIONERS OF
39	HERNANDO COUNTY, FLORIDA:
40	
41	<b>SECTION 1.</b> Recitals. The above recitals are incorporated herein by reference.
42 43	SECTION 2. Adopting CPAM-15-02. CPAM-15-02, attached as Exhibit "A" hereto, is
43 44	hereby approved and adopted and the Hernando County Comprehensive Plan Future Land Use
45	Map is amended accordingly, subject to Section 6 below.
46	

**SECTION 3.** Execution. The Chairman of the Hernando County Board of County 2 Commissioners is hereby authorized to execute this ordinance.

1

3

12

20

21

22 23

4 SECTION 4. Transmittal to Florida Department of Economic Opportunity (DEO). The 5 County shall transmit an executed copy of this ordinance to the State Land Planning Agency according to the Guidelines contained on the DEO website. 6 7

8 SECTION 5. Severability. It is declared to be the intent of the Board of County 9 Commissioners that if any section, subsection, clause, sentence, phrase, or provision of this 10 ordinance is for any reason held unconstitutional or invalid, the invalidity thereof shall not affect the validity of the remaining portions of this ordinance. 11

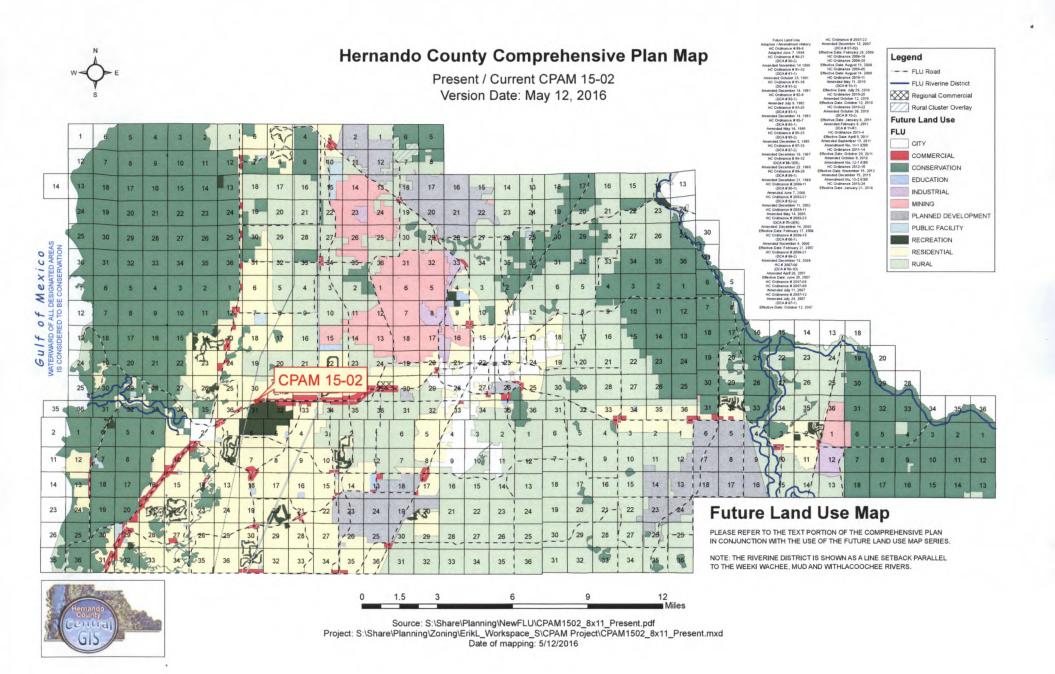
13 SECTION 6. Effective date. This Ordinance shall take effect upon filing with the 14 Florida Secretary of State; however, pursuant to § 163.3187(5)(c), Florida Statutes, CPAM-15-02 shall not become effective until 31 days after adoption by the BOCC (the date below), unless 15 challenged within 30 days from the date hereof. In the event of any timely challenge, CPAM-15-16 17 02 shall not become effective until the state land planning agency (DEO) or the Administration Commission, respectively, issues a final order determining that this adopted small scale 18 19 development amendment is in compliance.

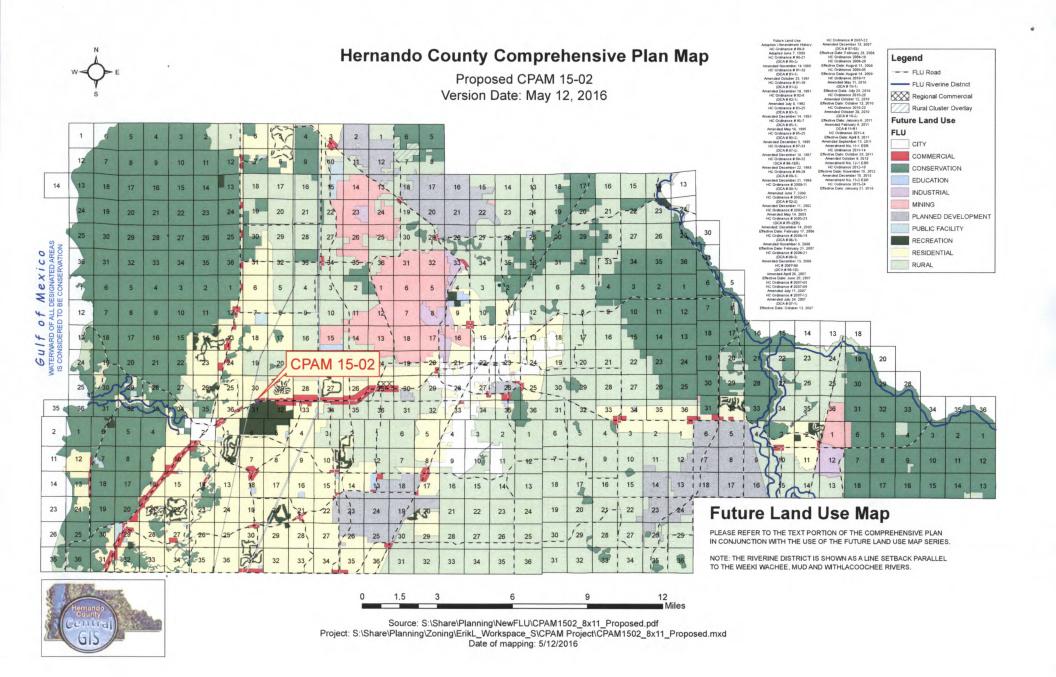
BE IT ORDAINED BY THE BOARD OF COUNTY COMMISSIONERS OF HERNANDO COUNTY in Regular Session this 12th day of July, 2016.

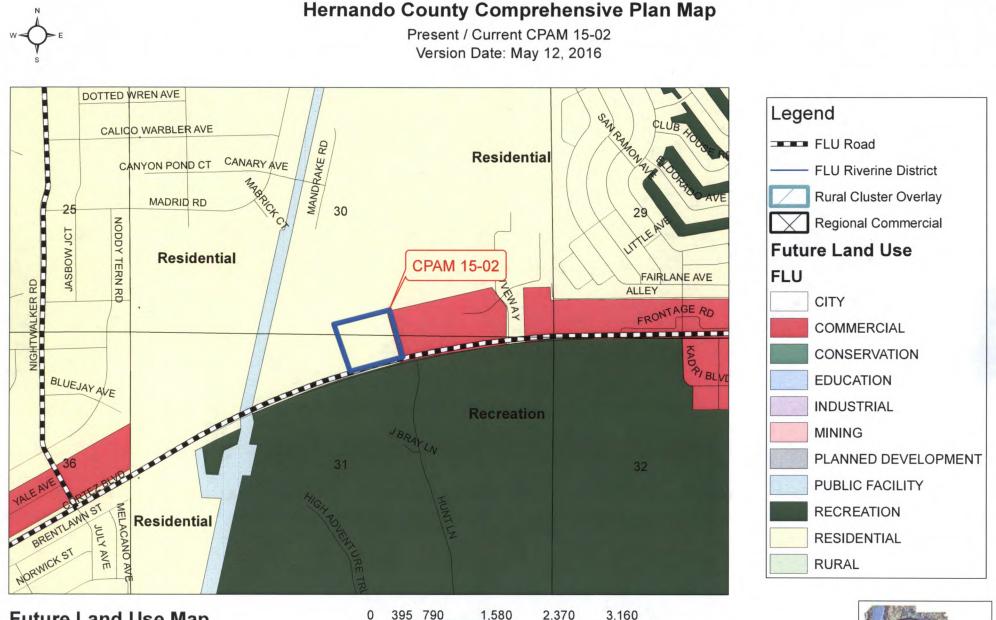
24 **BOARD OF COUNTY** 25 COMMISSIONERS 26 **HERNANDO COUNTY, FLORIDA** 27 28 29 30 BARBEE, JR JAMES E. ADKINS, CHAIRMAN 31 32 33 (SEAL) SFA 34 Approved as to Form and 35 Legal Sufficiency 36 COUNTY 37 38 Deseph DiNovo 39 Assistant County Attorney 40 41 42

## EXHIBIT A

## **CPAM-15-02**







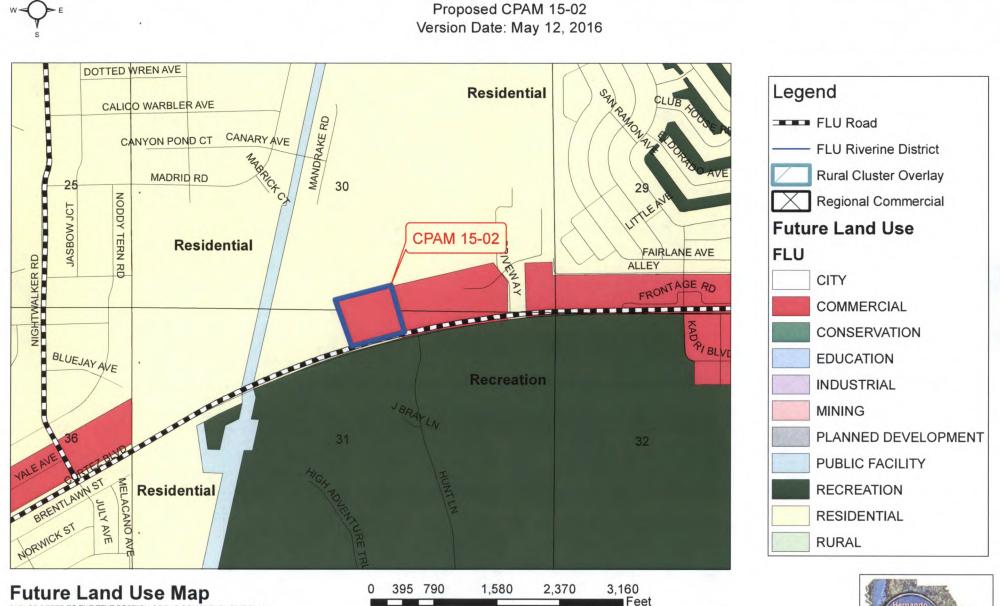
**Future Land Use Map** 

PLEASE REFER TO THE TEXT PORTION OF THE COMPREHENSIVE PLAN IN CONJUNCTION WITH THE USE OF, THE FUTURE LAND USE MAP SERIES. TO THE WEEKI WACHEE, MUD AND WITHLACOOCHEE RIVERS.

Source: S:\Share\Planning\NewFLU\CPAM1502a\_Detail\_8x11.pdf NOTE: THE RIVERINE DISTRICT IS SHOWN AS A LINE SETBACK PARALLEL Project: S:\Share\Planning\Zoning\ErikL\_Workspace\_S\CPAM Project\CPAM1502a\_8x11\_Detail.mxd Date of mapping: 5/12/2016

Feet





Hernando County Comprehensive Plan Map

PLEASE REFER TO THE TEXT PORTION OF THE COMPREHENSIVE PLAN IN CONJUNCTION WITH THE USE OF THE FUTURE LAND USE MAP SERIES. TO THE WEEKI WACHEE, MUD AND WITHLACOOCHEE RIVERS.

Source: S:\Share\Planning\NewFLU\CPAM1502b\_Detail\_8x11.pdf NOTE: THE RIVERINE DISTRICT IS SHOWN AS A LINE SETBACK PARALLEL Project: S:\Share\Planning\Zoning\ErikL Workspace S\CPAM Project\CPAM1502b 8x11 Detail.mxd Date of mapping: 5/12/2016

